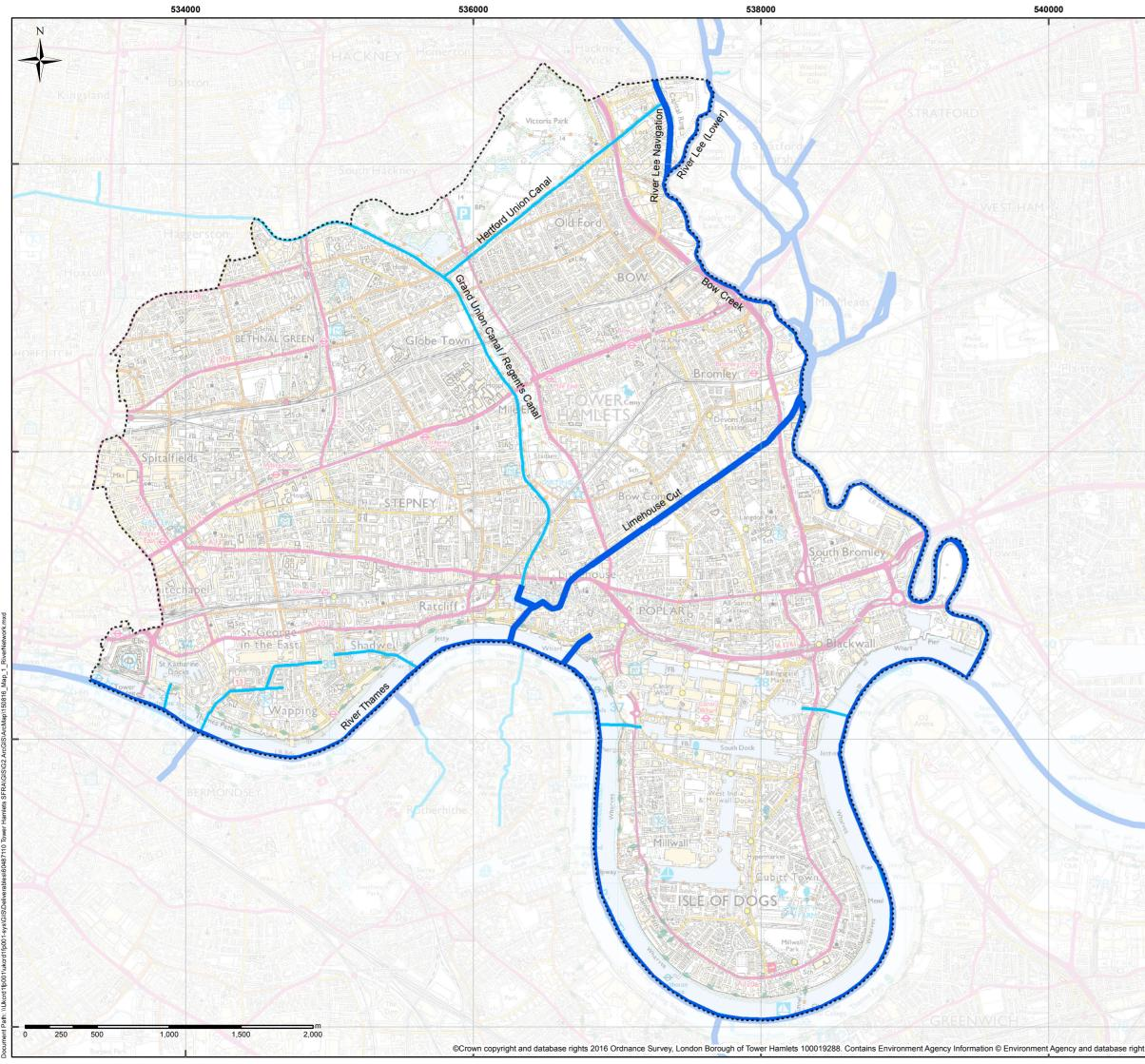
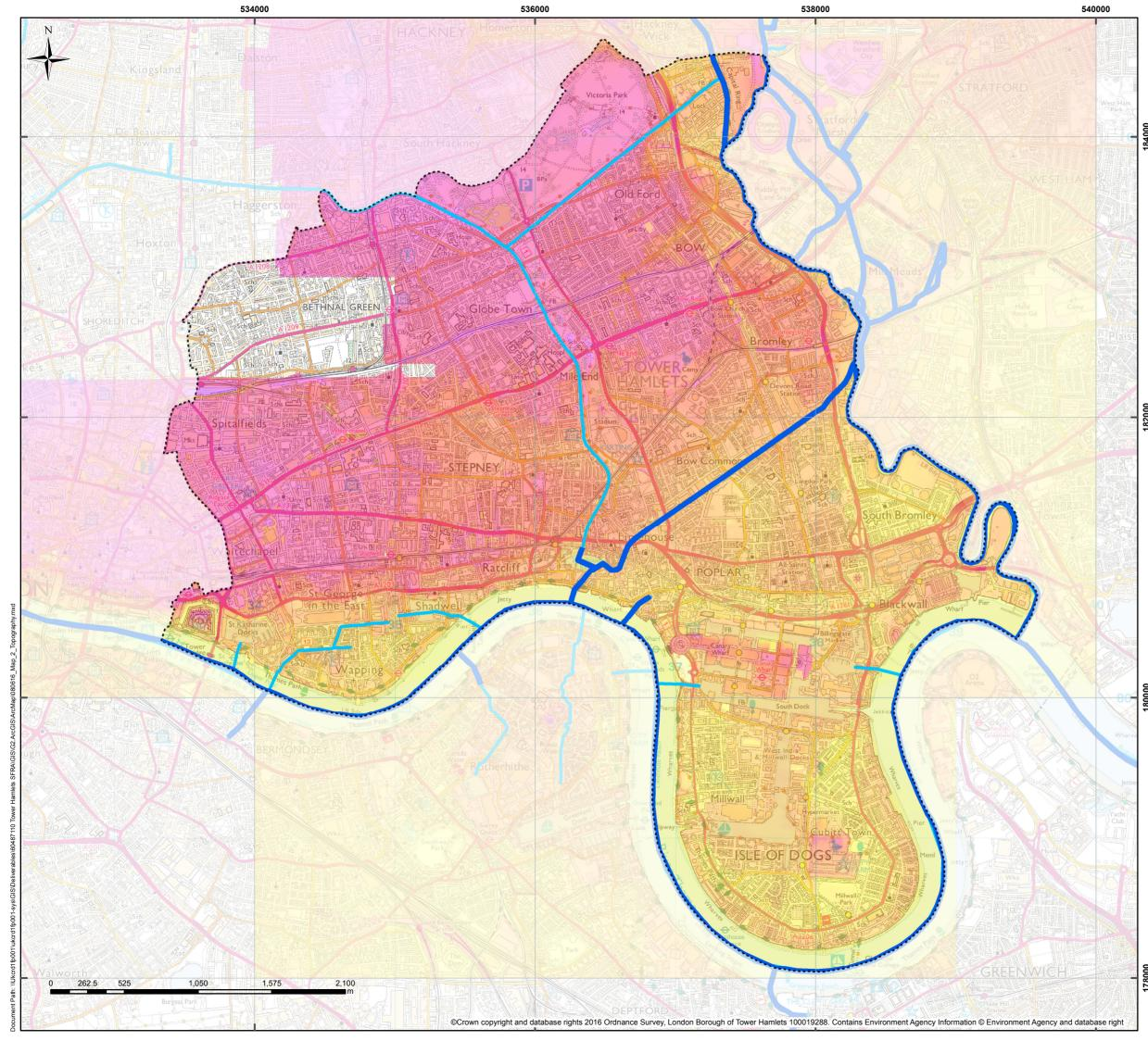


# **List of Maps**

Map Number	Figure Title
Map 001	River Network
Map 002	Topography
Map 003A	Superficial Geology
Map 003B	Bedrock Geology
Map 004	Flooding History
Map 005	Flood Risk From Rivers And Sea
Map 006	Flood Map for Surface Water
Map 007	Areas at Risk of Flooding from Groundwater
Map 008	Flood Risk From Reservoirs
Map 009	Flood Risk Management Infrastructure
Map 010	Flood Warning Areas
Map 011	SuDS Infiltration Suitability
Map 012A	Breach Assessment – Maximum Predicted Flood Extents
Map 012B	Breach Assessment – 2100 Year Maximum Predicted Flood Depth
Map 012C	Breach Assessment – 2100 Year Maximum Predicted Flood Velocity
Map 012D	Breach Assessment – 2100 Year Maximum Predicted Flood Hazard
Map 013A - C	Modelled Fluvial Flood Outlines – Defended Scenario
Map 014	Allocated Development Sites



開催	LEGE	ND					
		Tower Ha	amlets Borc	ough Boundary			
		Main Riv	er				
国		Canal					
184000							
by I							
82000							
本C Sch 国間							
F							
80000							
180							
		TC	OWER HAMLE	rs			
	Strategic Flood Risk Assessment						
THE A		ECO	M	Sunley House, 4 Bedford Park Croydon, Surrey, CR0 2AP			
	www.aecom.com						
The second	River Network						
THE PLAN	GIS: BN	Checked: AD	Approved: GP	Date: 17/08/2016			
78000	I	Map 001		ale - 1:25,000			
178	by third parties and refern	e budget for fees and the terms ed to herein has not been cheo	s of reference agreed between	r Client, and in accordance with generally accepted AECOM and the Client. Any information provided ass otherwise expressly stated in the document. ment of AECOM.			





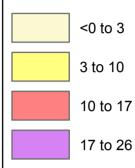


Tower Hamlets Borough Boundary

Main River

Canal

## Topography (m AOD)



### NOTE: Full LiDAR coverage for the borough is not available



## Strategic Flood Risk Assessment



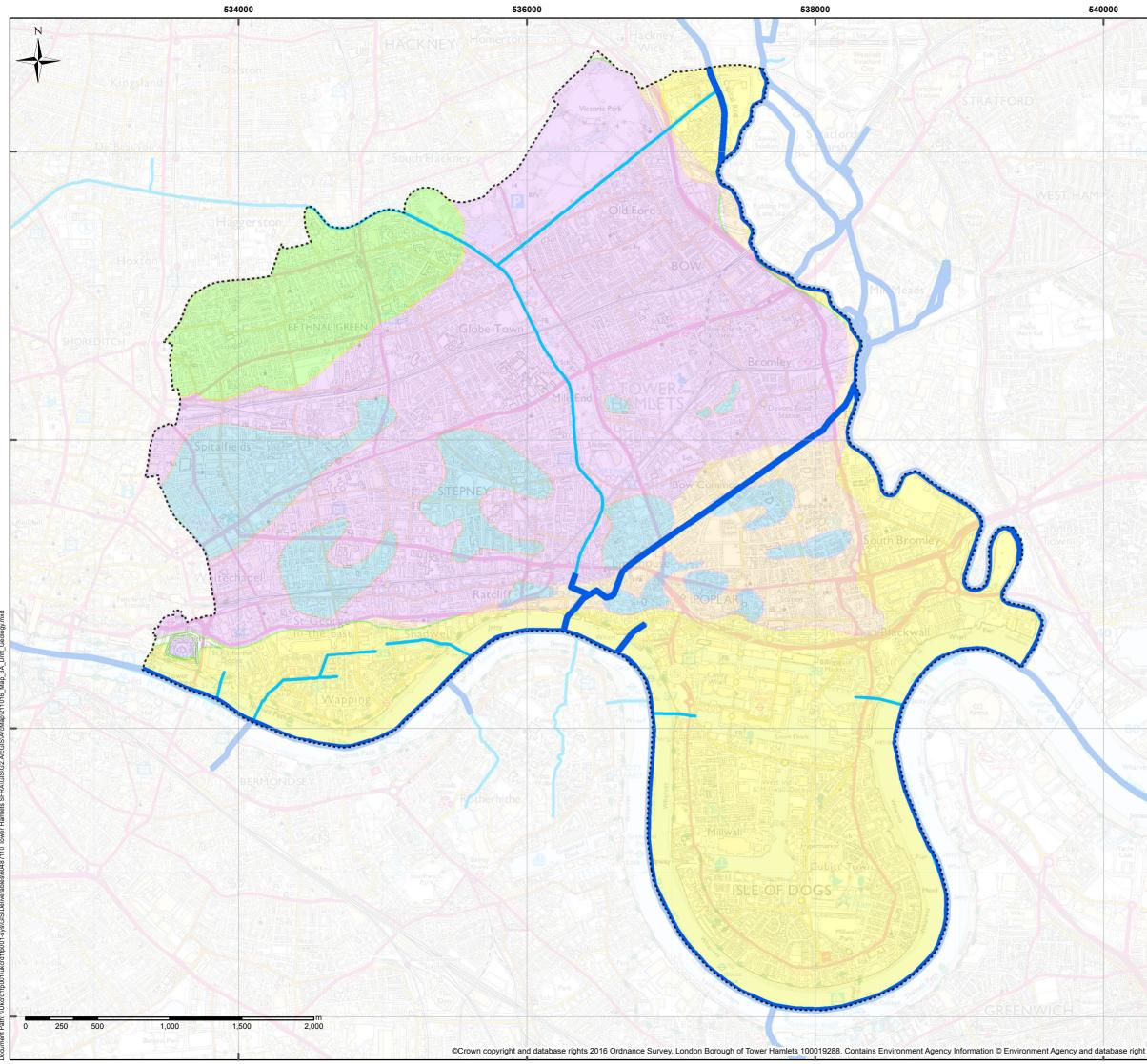
Sunley House, 4 Bedford Park Croydon, Surrey, CR0 2AP


Tel: +44 (0) 208 639 3500 www.aecom.com

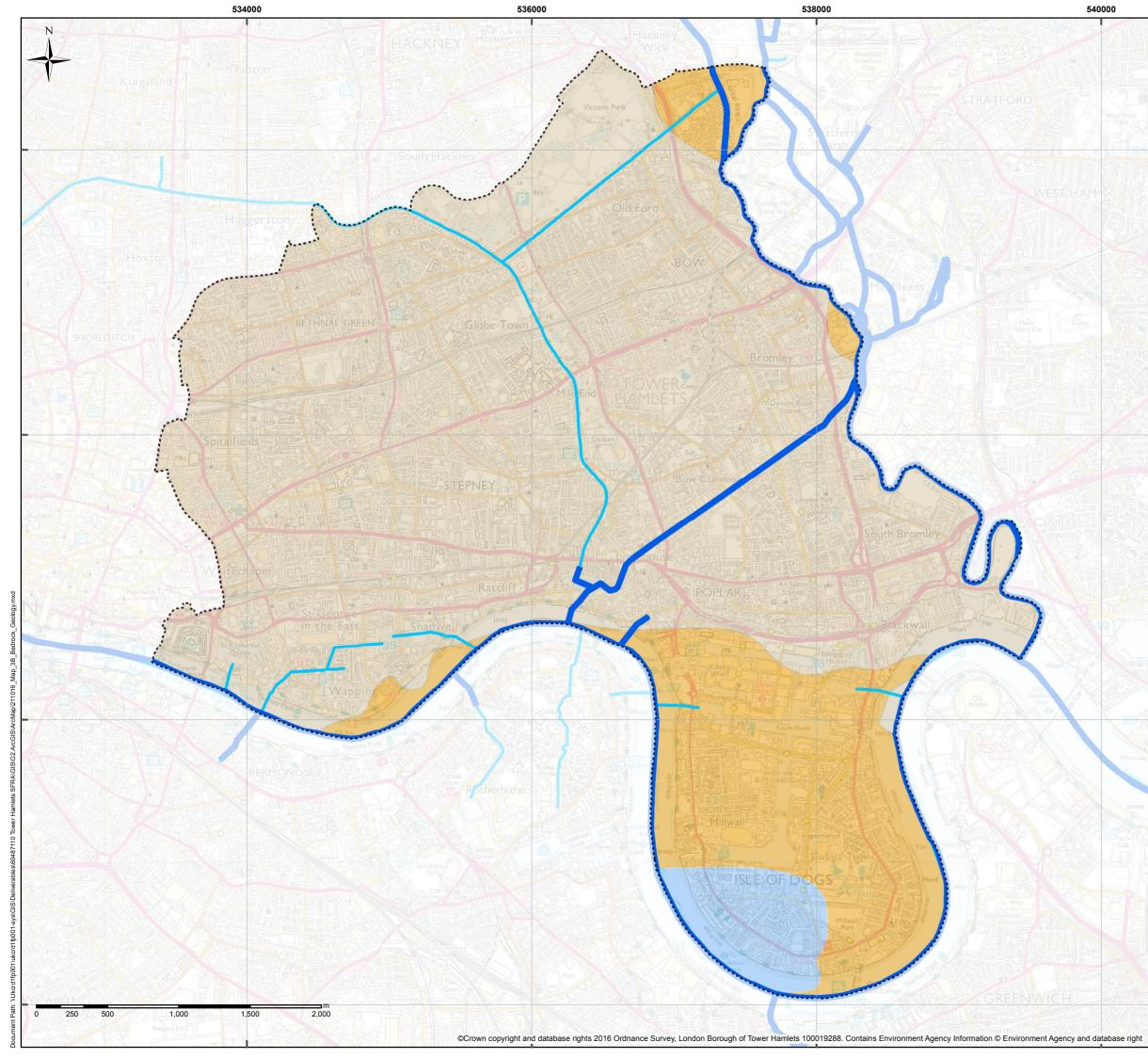
## Topography


1/ 80	Map 002		S	cale - 1:25,000
8	GIS: BN	Checked: AD	 oroved: GP	Date: 13/06/2016

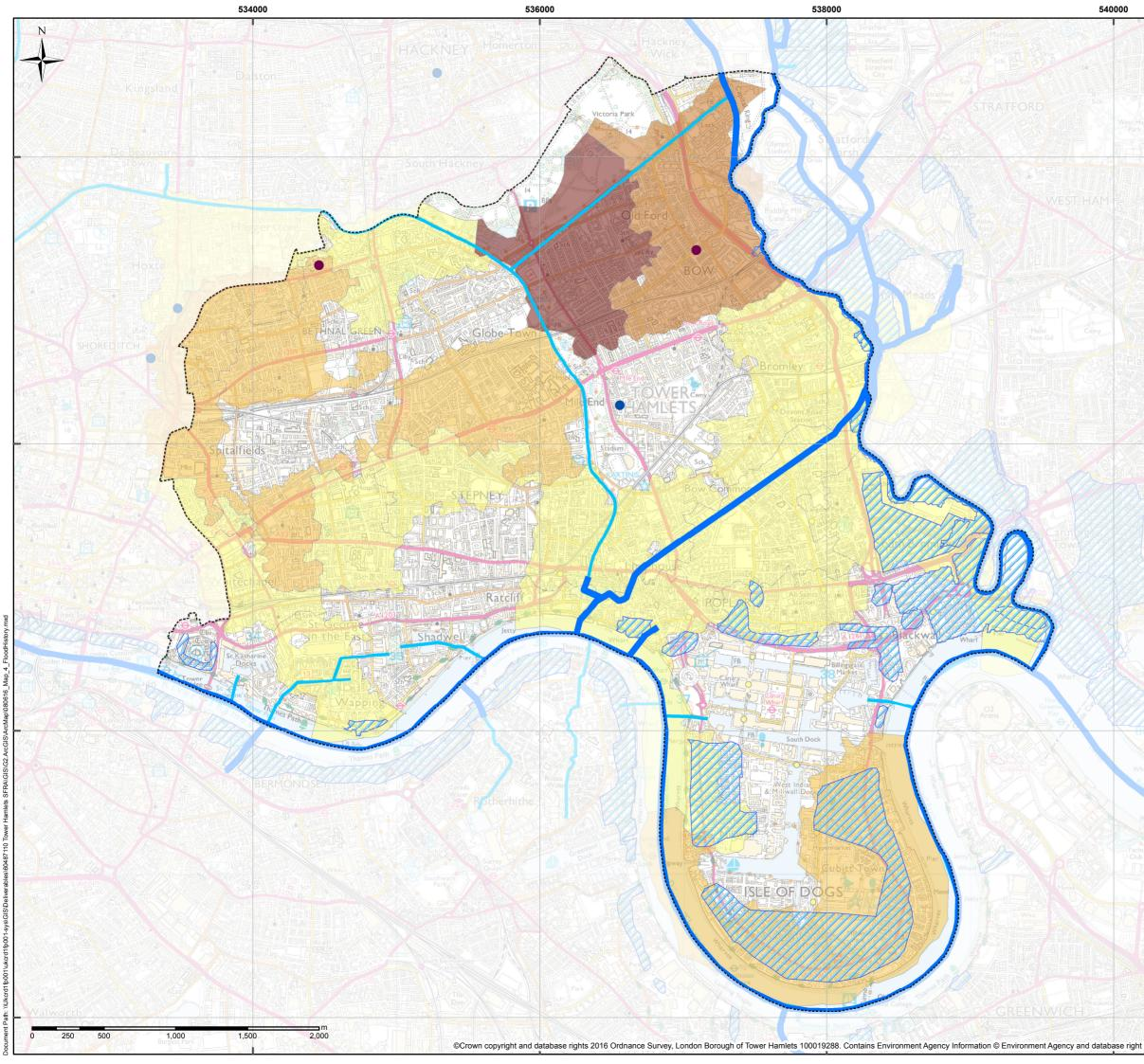
This document has been prepared by AECOM Limited ("AECOM) for the sole use of our Client, and in accordance with generally accepted consultancy principles, the budget for fees and the terms of reference agreed between AECOM and the Client. Any information provided by third parties and referred to herein has not been checked or verified by AECOM, unless otherwise expressly stated in the document. No third party may rely upon this document without the prior and express written agreement of AECOM.

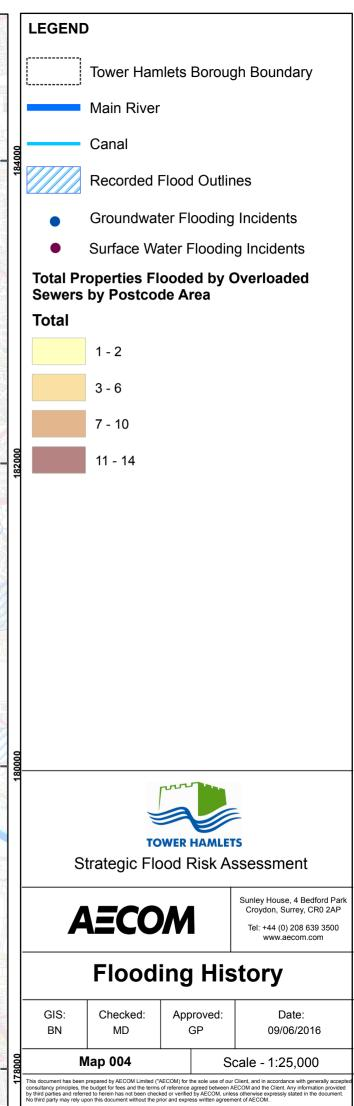


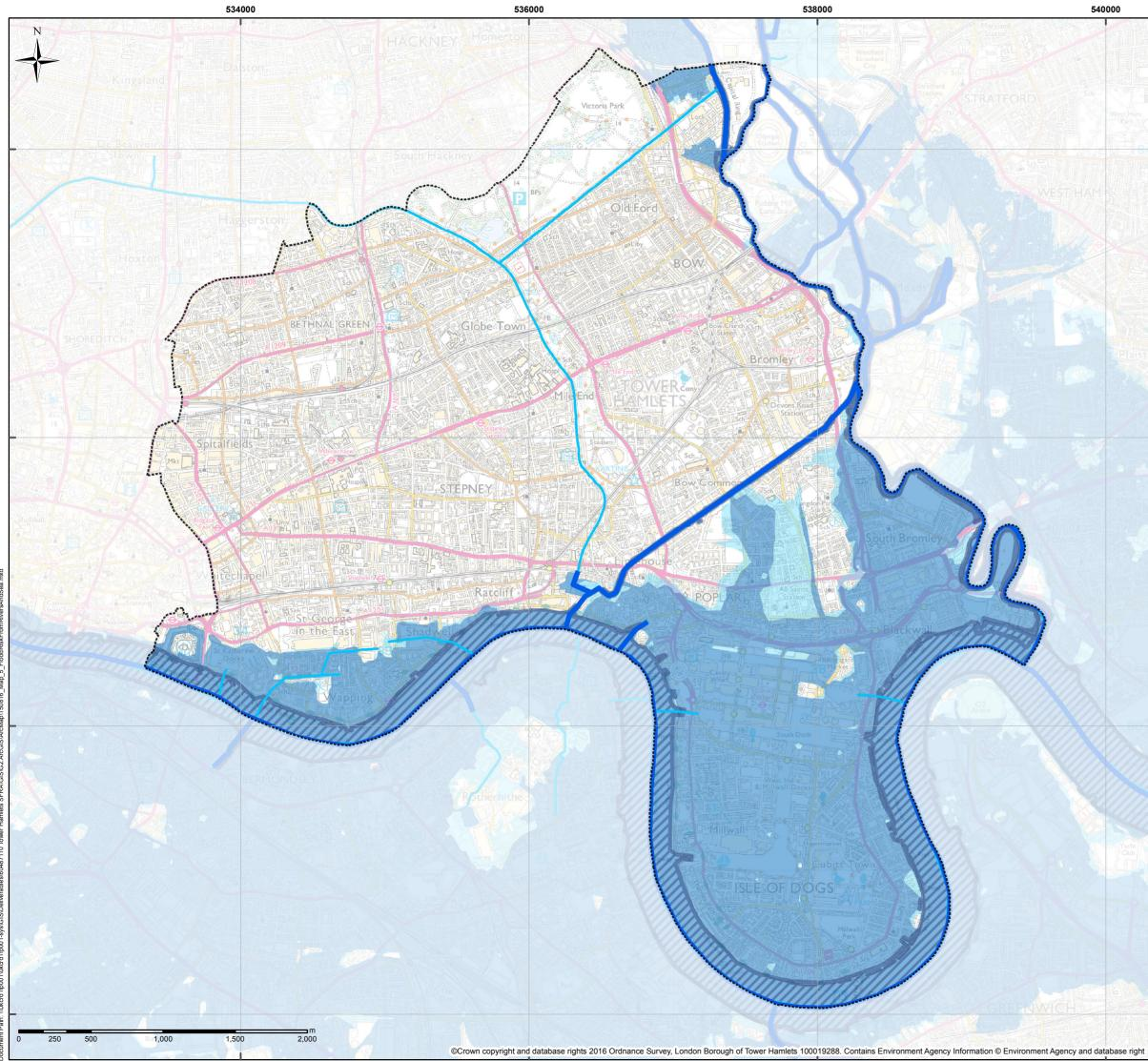







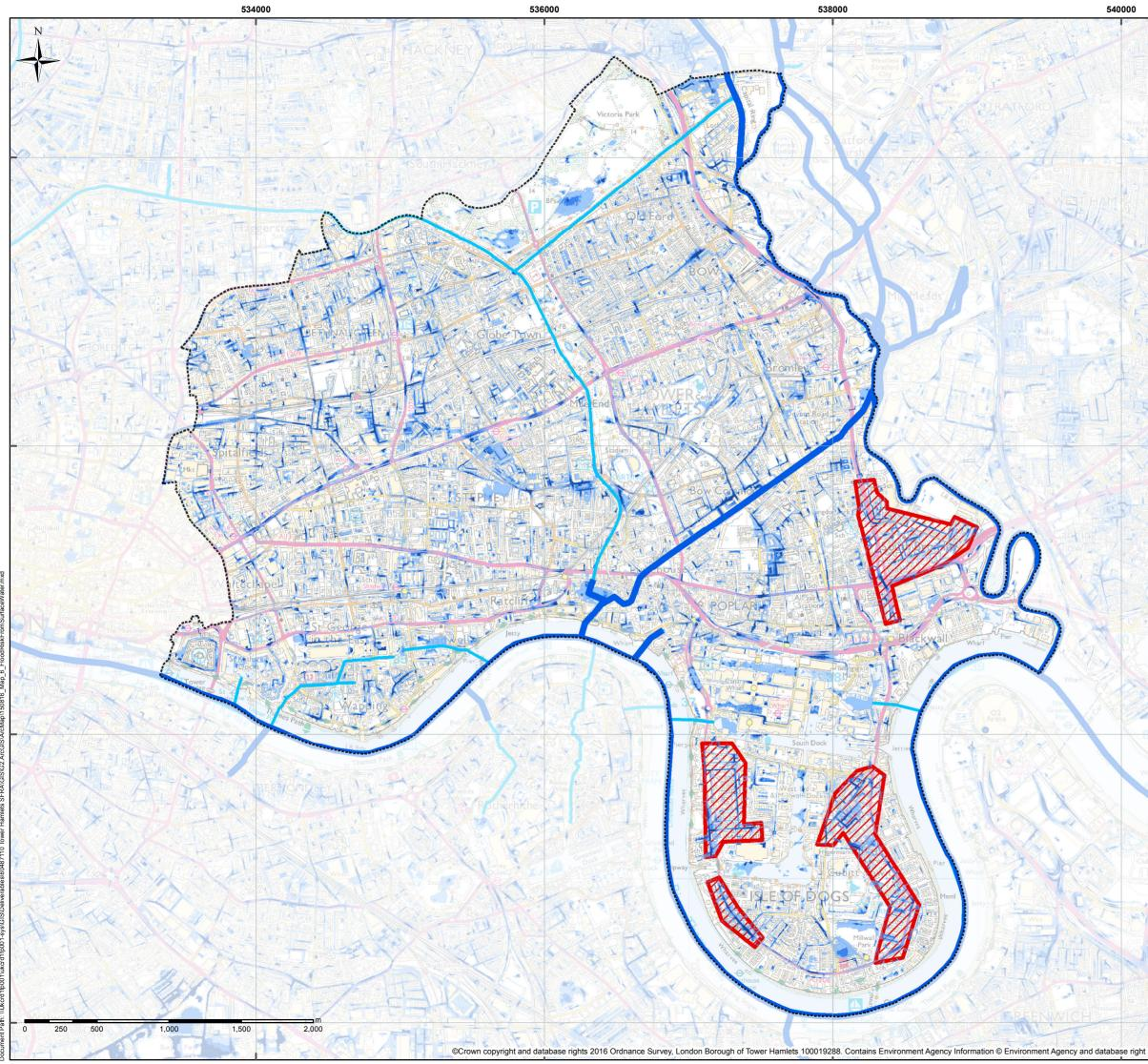





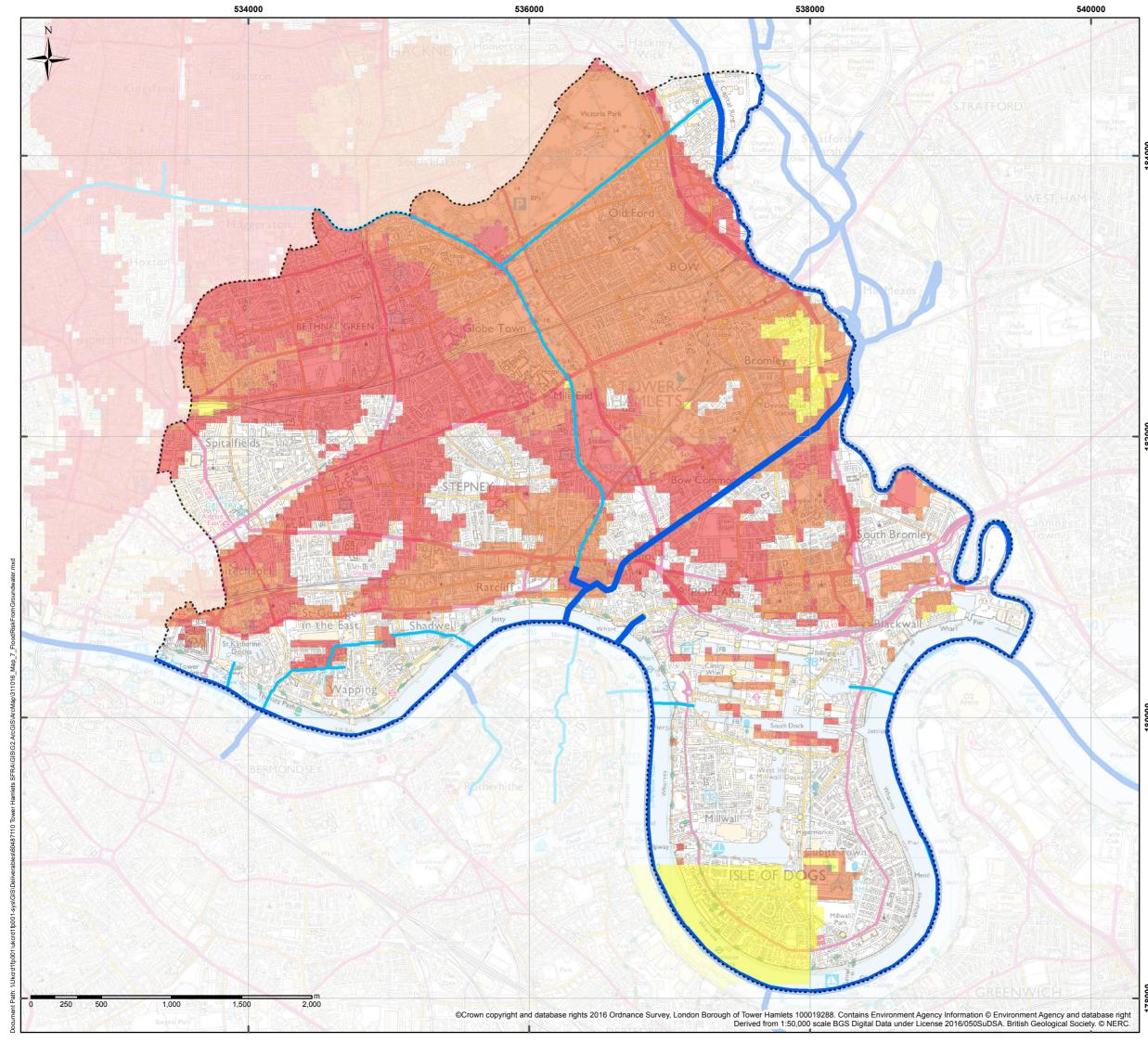




This document has been prepared by AECOM Limited ("AECOM) for the sole use of our Client, and in accordance with generally accept consultancy principles, the budget for fees and the terms of reference agreed between AECOM and the Client. Any information provided by third parties and referred to herein has not been checked or verified by AECOM, unless otherwise expressly stated in the document. No third party may rely upon this document without the prior and express written agreement of AECOM.







#### LEGEND



Tower Hamlets Borough Boundary

EA Main River

Canal

#### **Risk of Groundwater Flooding**



Limited potential for groundwater flooding

Potential for groundwater flooding below ground level

Potential for groundwater flooding to occur at surface

#### NOTE:

This map provides only a high level indication of groundwater flooding susceptibility, based on generic broad scale assumptions. This data should not be used in isolation to indicate risk of groundwater flooding, but should be considered in conjunction with other relevant information and site-specific investigation.



#### Strategic Flood Risk Assessment



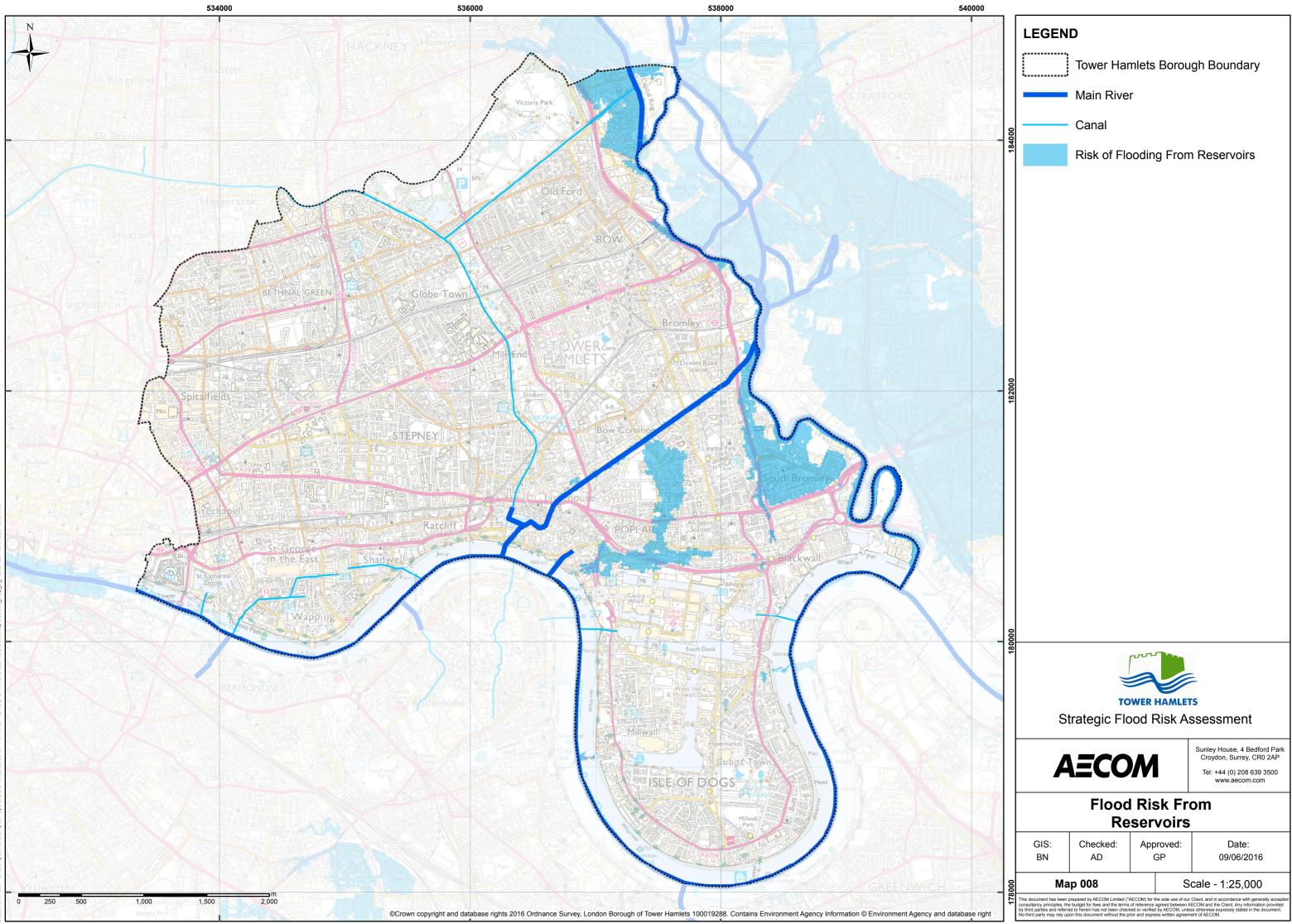
Sunley House, 4 Bedford Park Croydon, Surrey, CR0 2AP

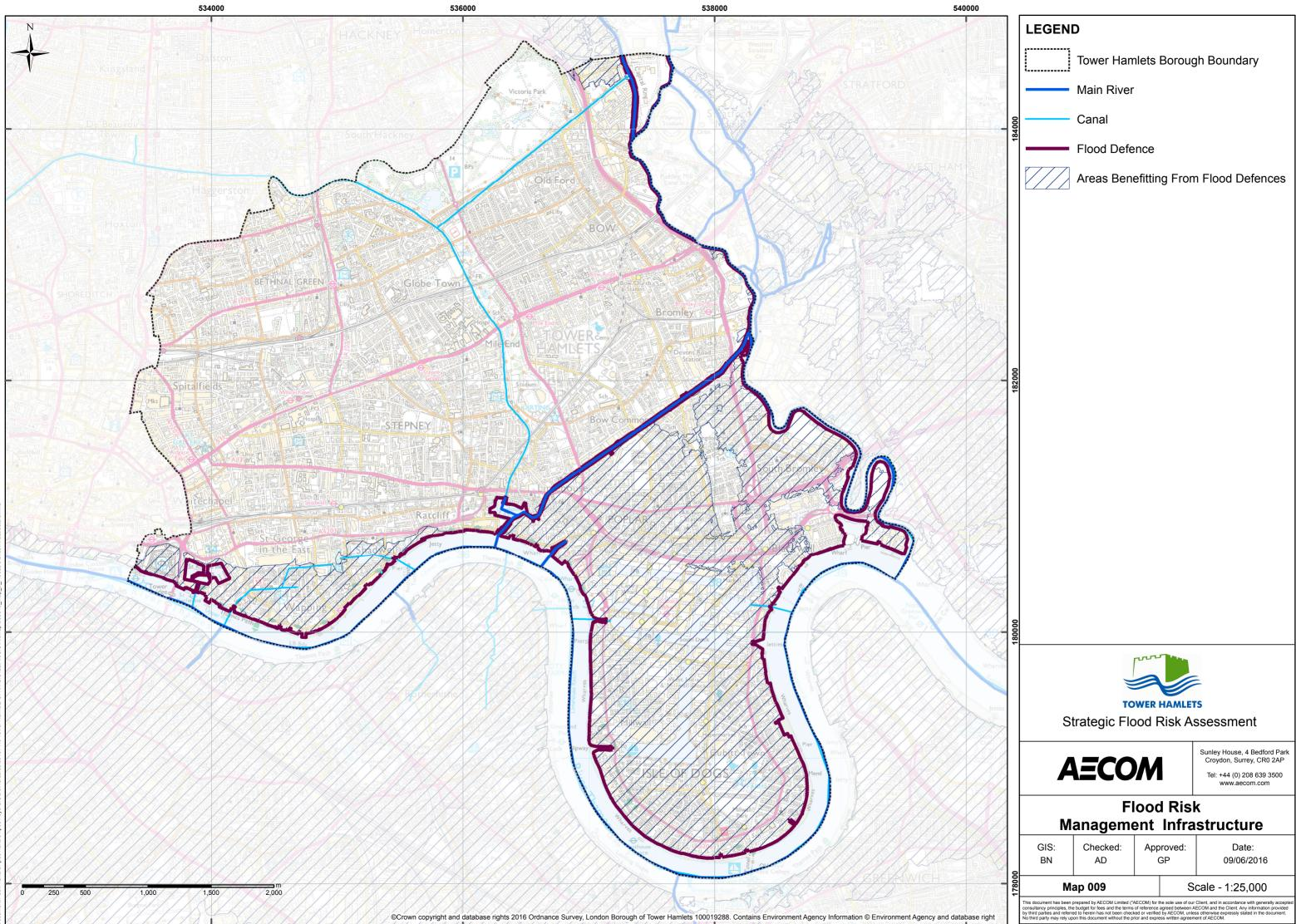
Tel: +44 (0) 208 639 3500 www.aecom.com

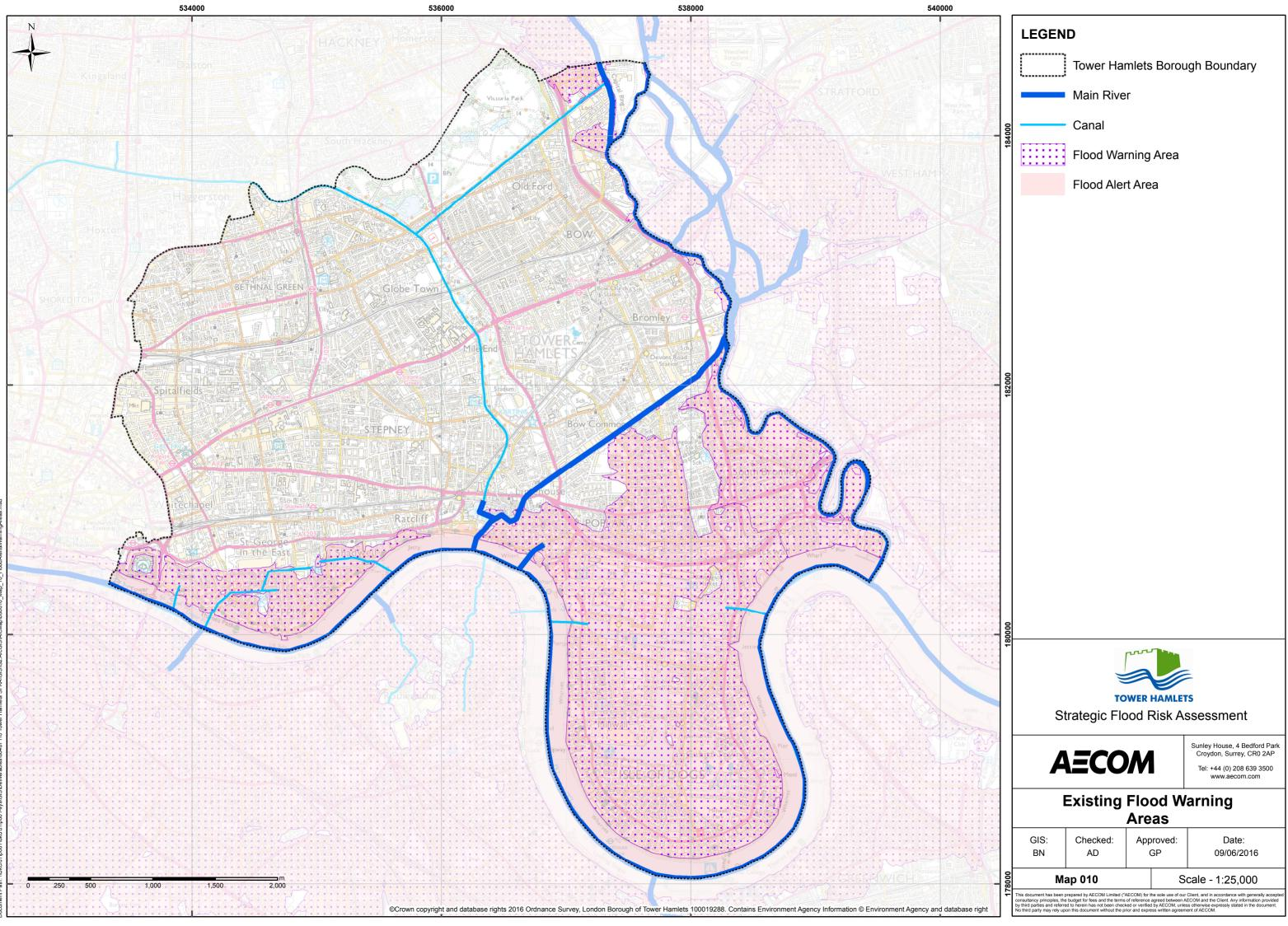
## Areas at Risk of Flooding from Groundwater

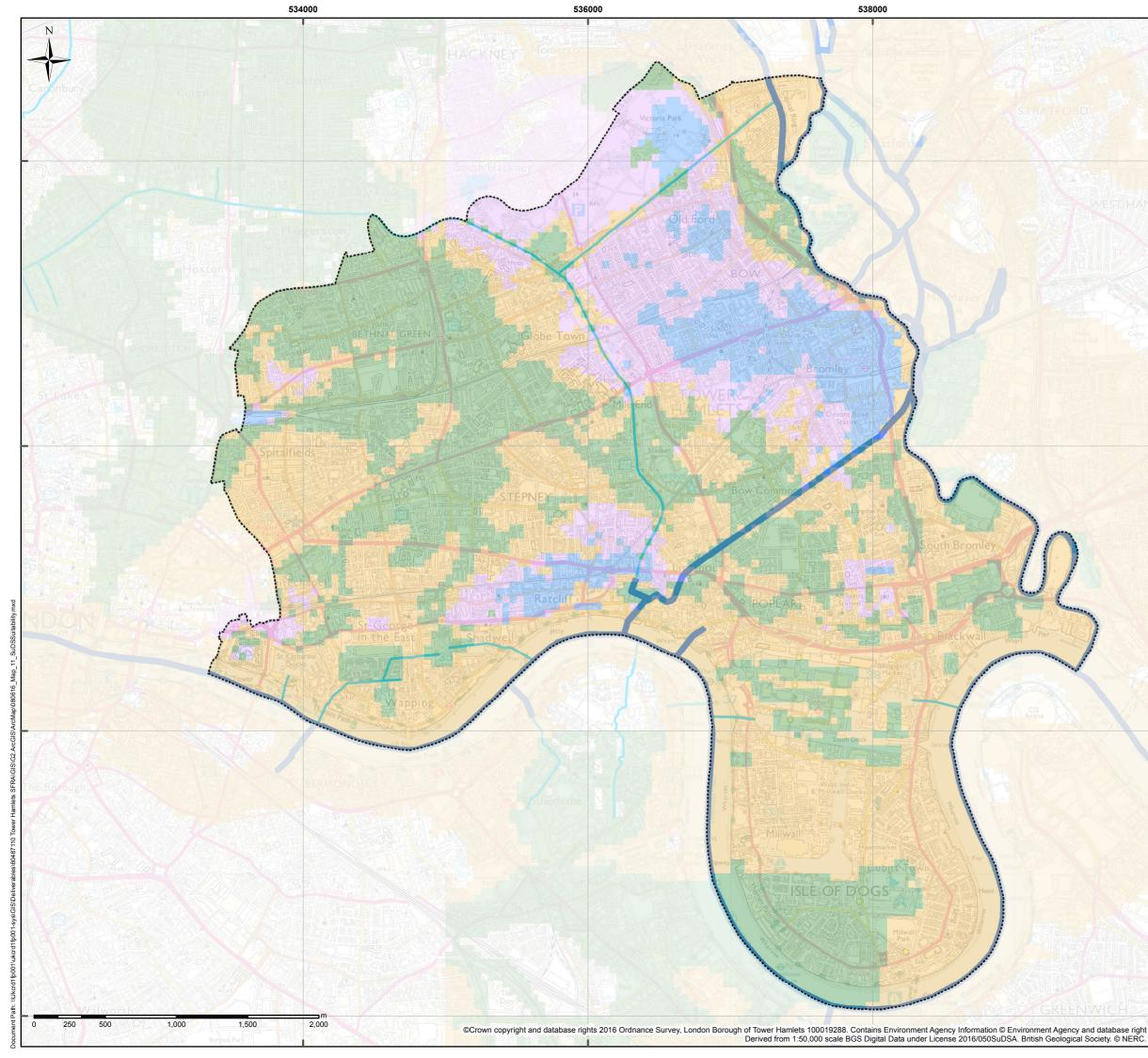
GIS: BN	Checked: AD	Approved: GP		Date: 31/10/2016	
Мар 007			Scale - 1:25,000		
This document has been prepared by AECOM Limited ("AECOM) for the sole use of our Client, and in accordance with generally accert					


This document has been prepared by AFECOM Limited ("AEVOM) for the sole use of our Client, and in accordance with generally accepted consultancy principles, the budyet for fees and the terms of reference agreed between AECOM and the Client. Any information provided by third parties and referred to herein has not been checked or verified by AECOM, unless otherwise expressly stated in the document. No third party may rely upon this document without the prior and express written agreement of AECOM.

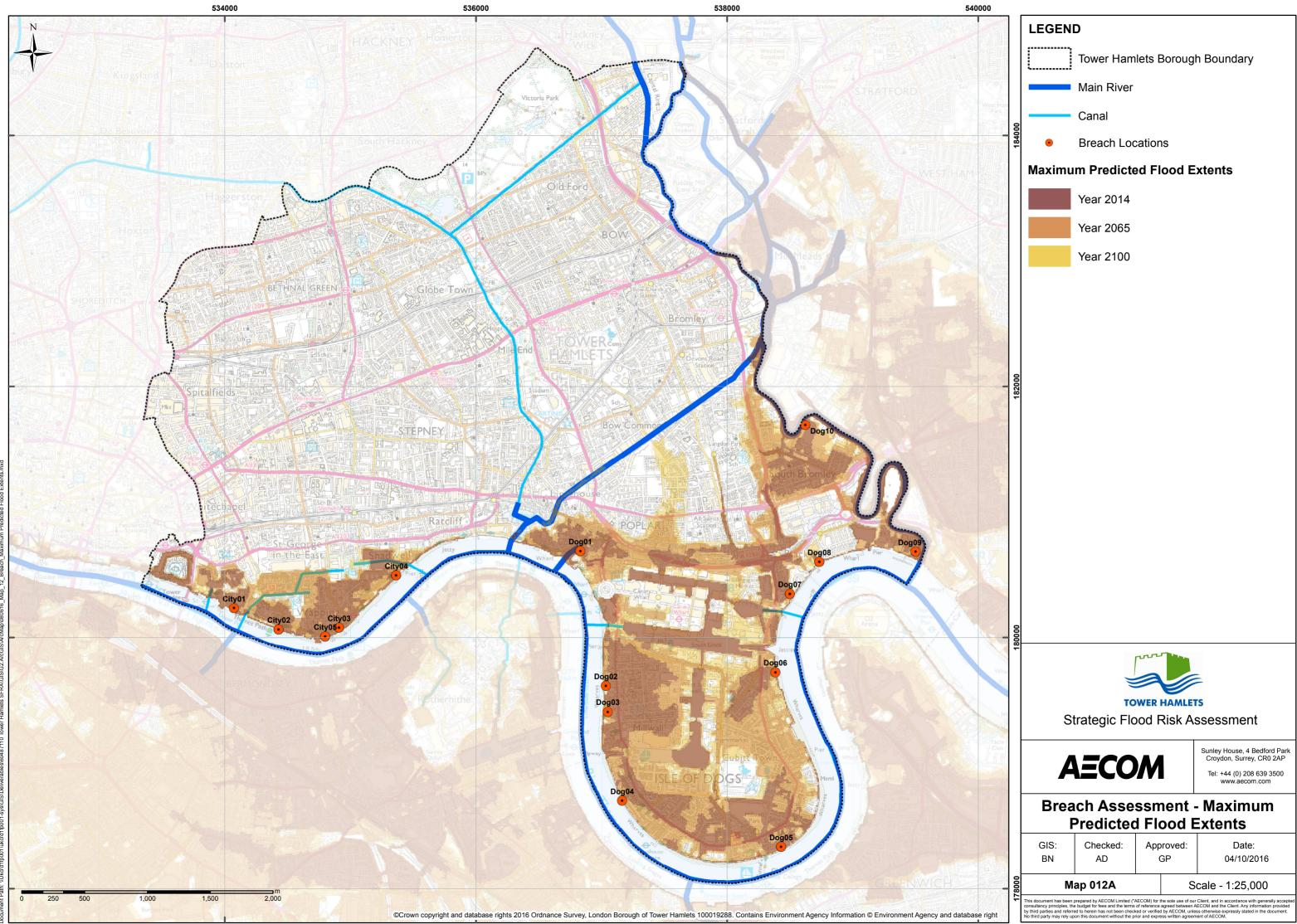


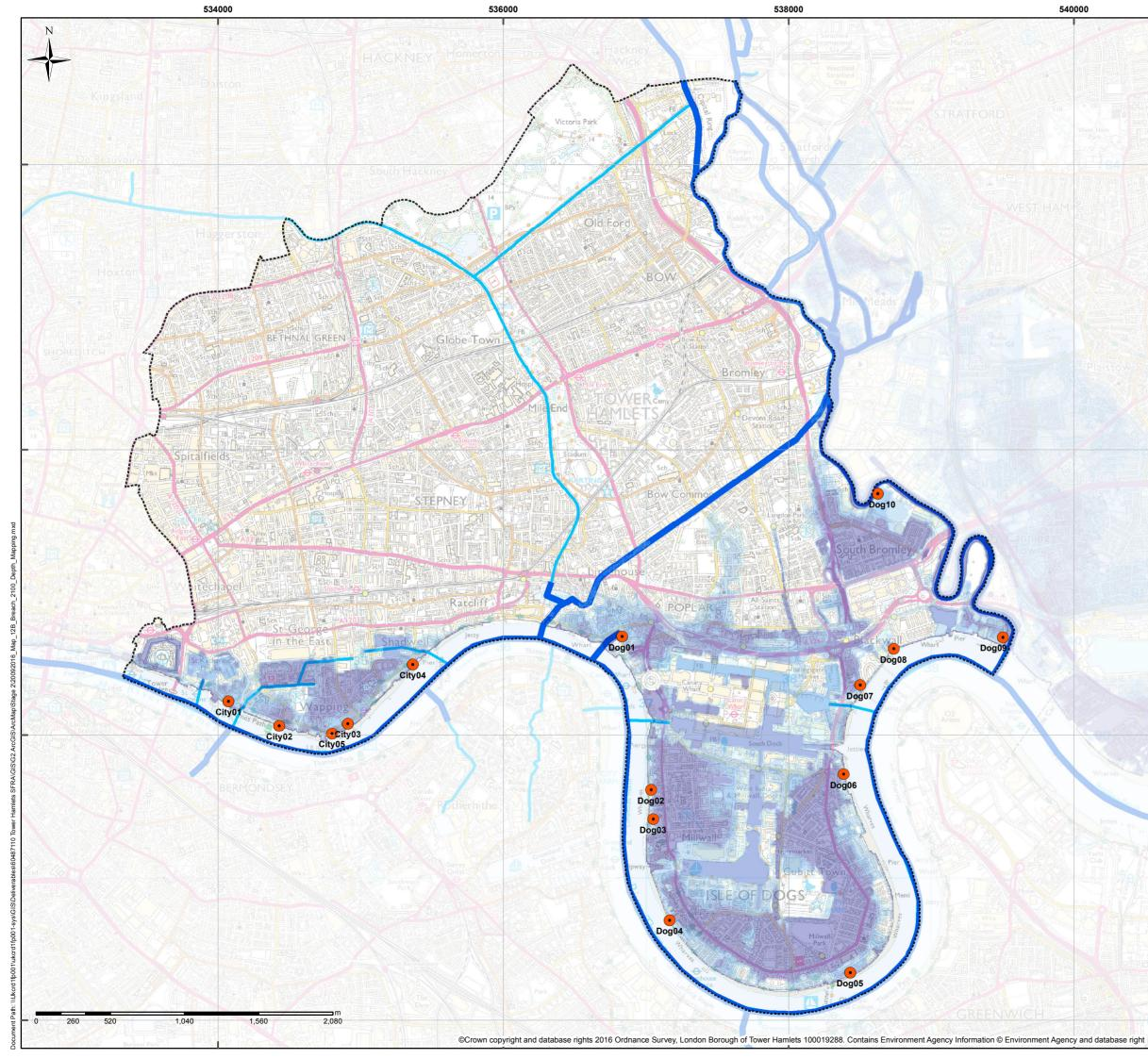





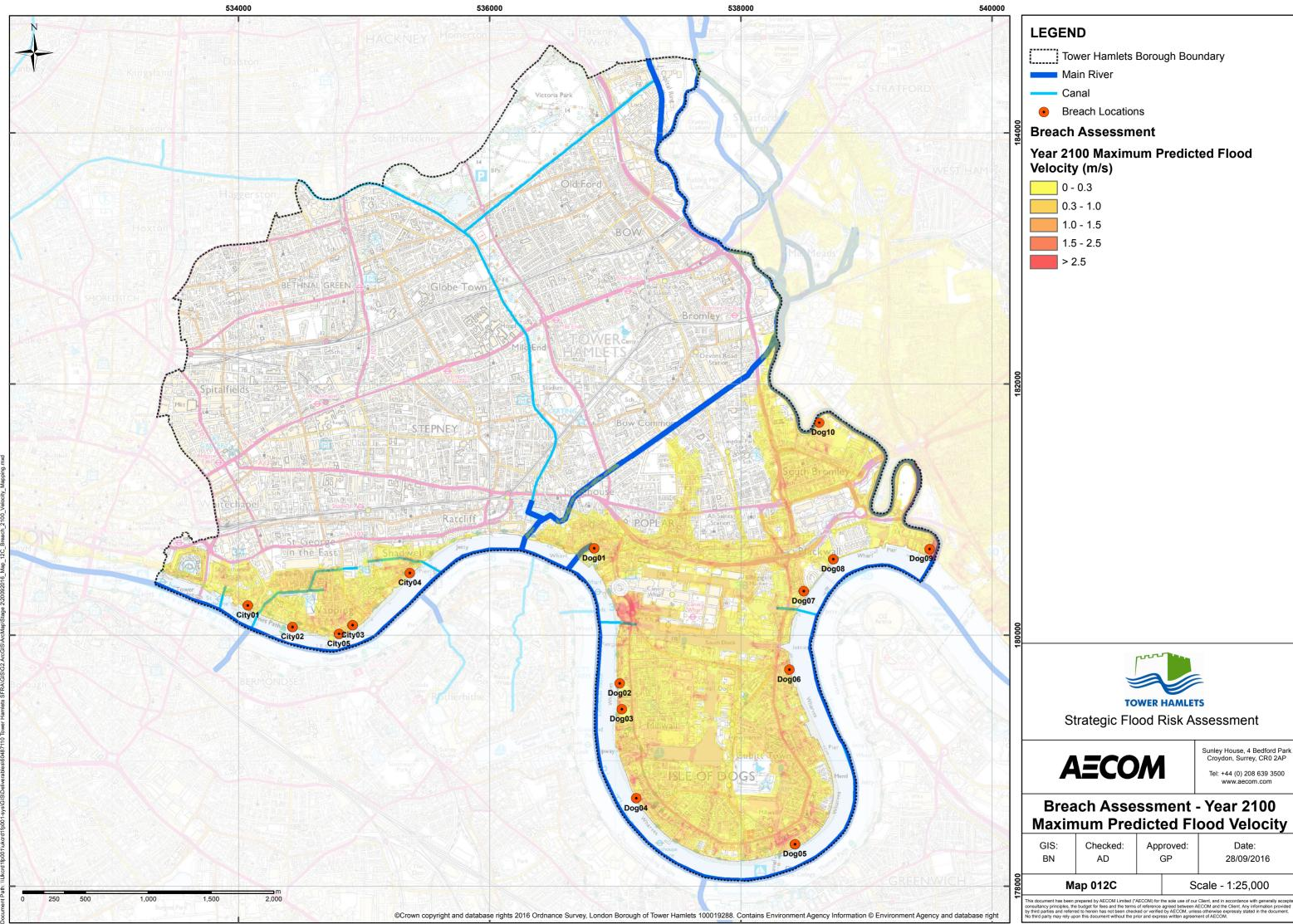


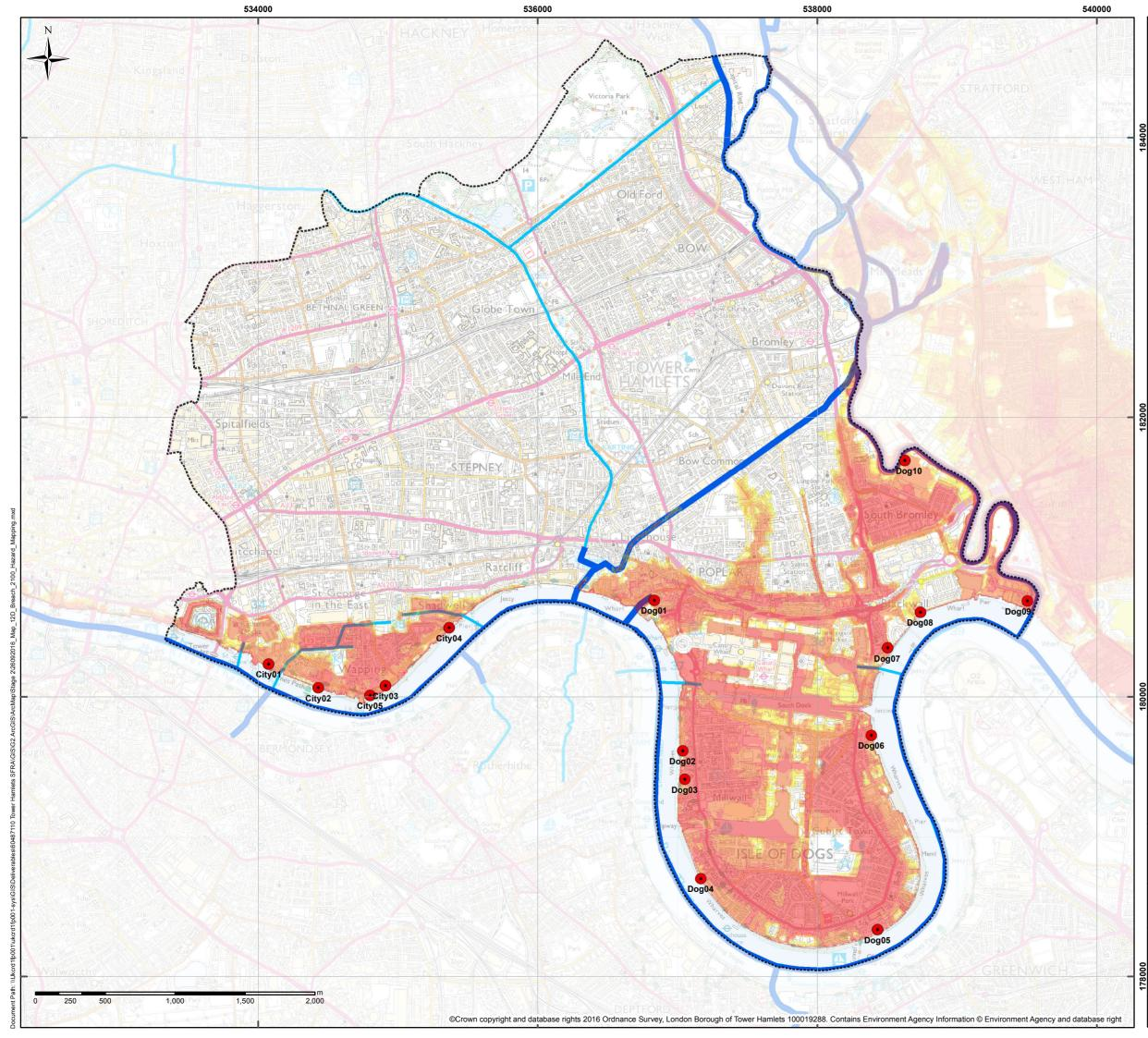












## LEGEND

Tower Hamlets Borough Boundary

Main River

- Canal

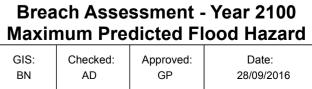
Breach Locations

#### **Breach Assessment**

Year 2100 Maximum Predicted Flood Hazard

- > 0.75 (Low Hazard)
- 0.75 1.25 (Danger for Some)
- 1.25 2 (Danger for Most)
- > 2.0 (Danger for All)

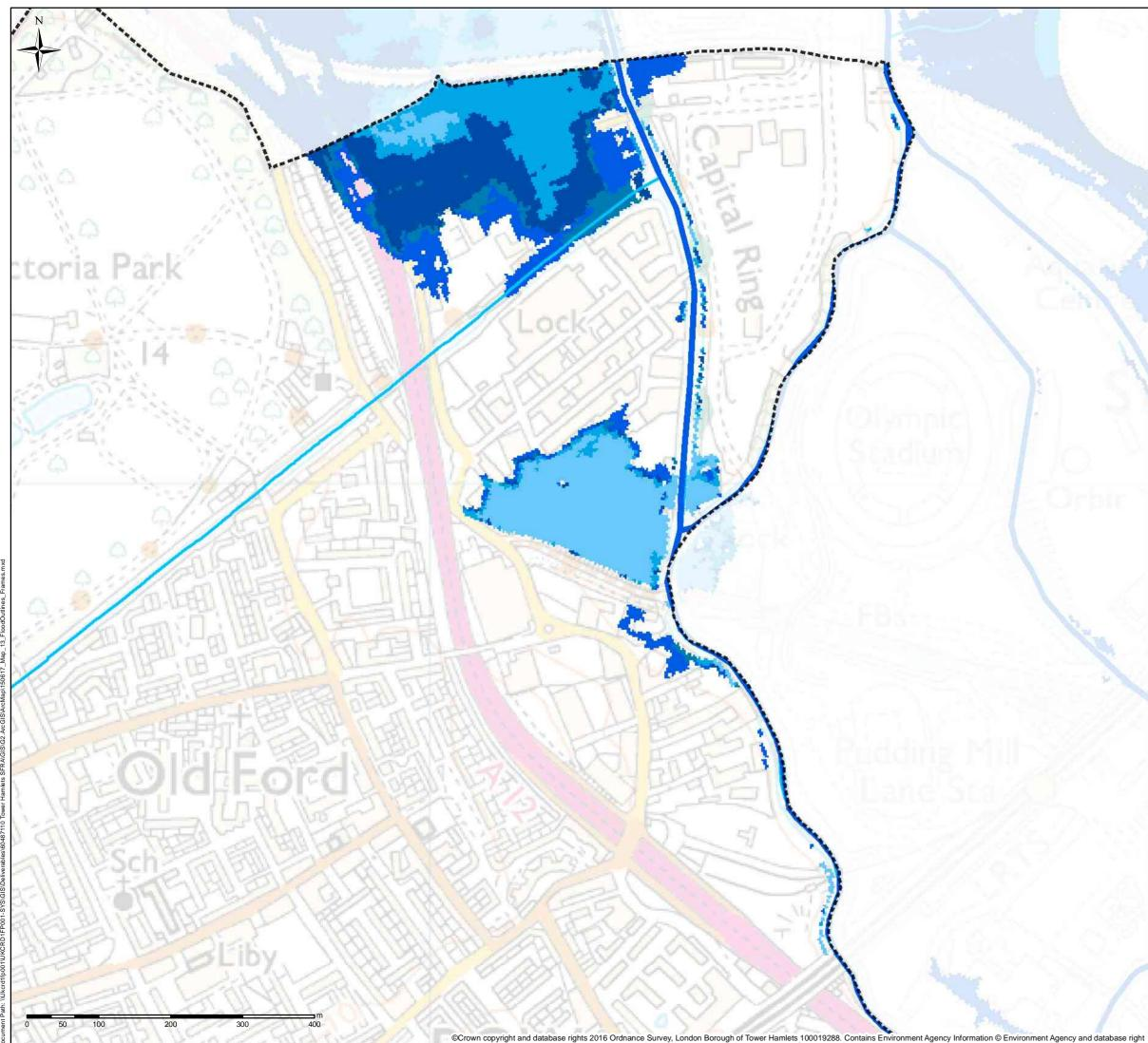


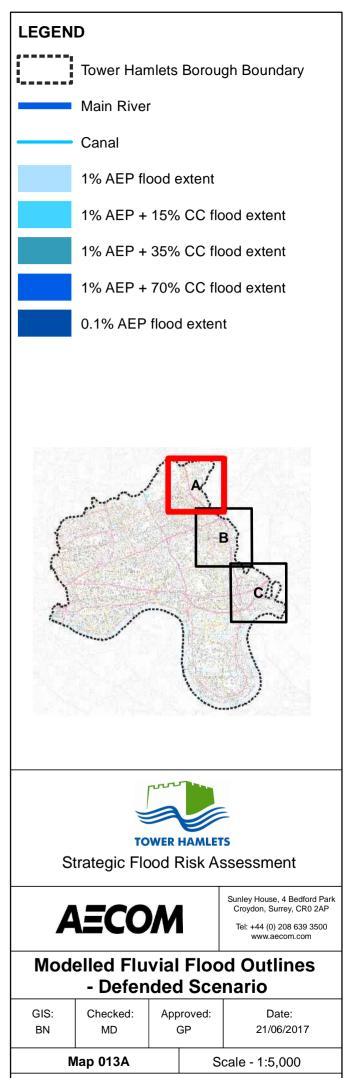


## Map 012D

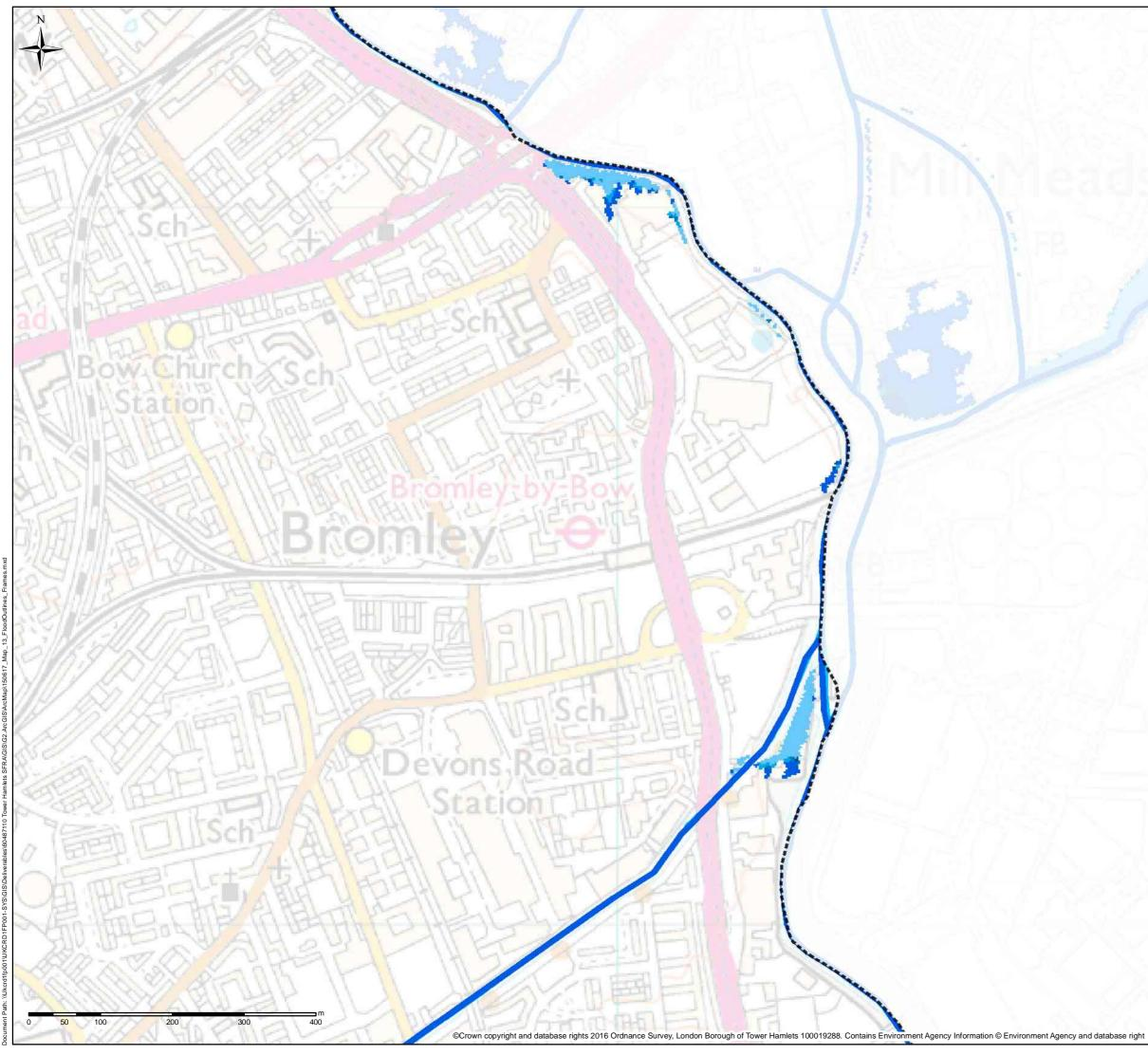
This document has been prepared by AECOM Limited ("AECOM) for the sole use of our Client, and in accordance with generally accepted consultancy principles, the budget for fees and the terms of reference agreed between AECOM and the Client. Any information provided by third parties and referred to herein has not been checked or verified by AECOM, unless otherwise expressly stated in the document. No third party may rely upon this document without the prior and express written agreement of AECOM.

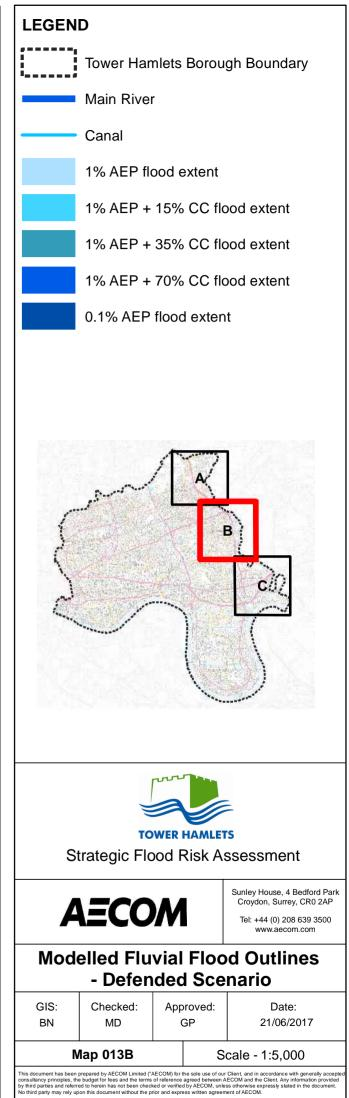
Scale - 1:25,000

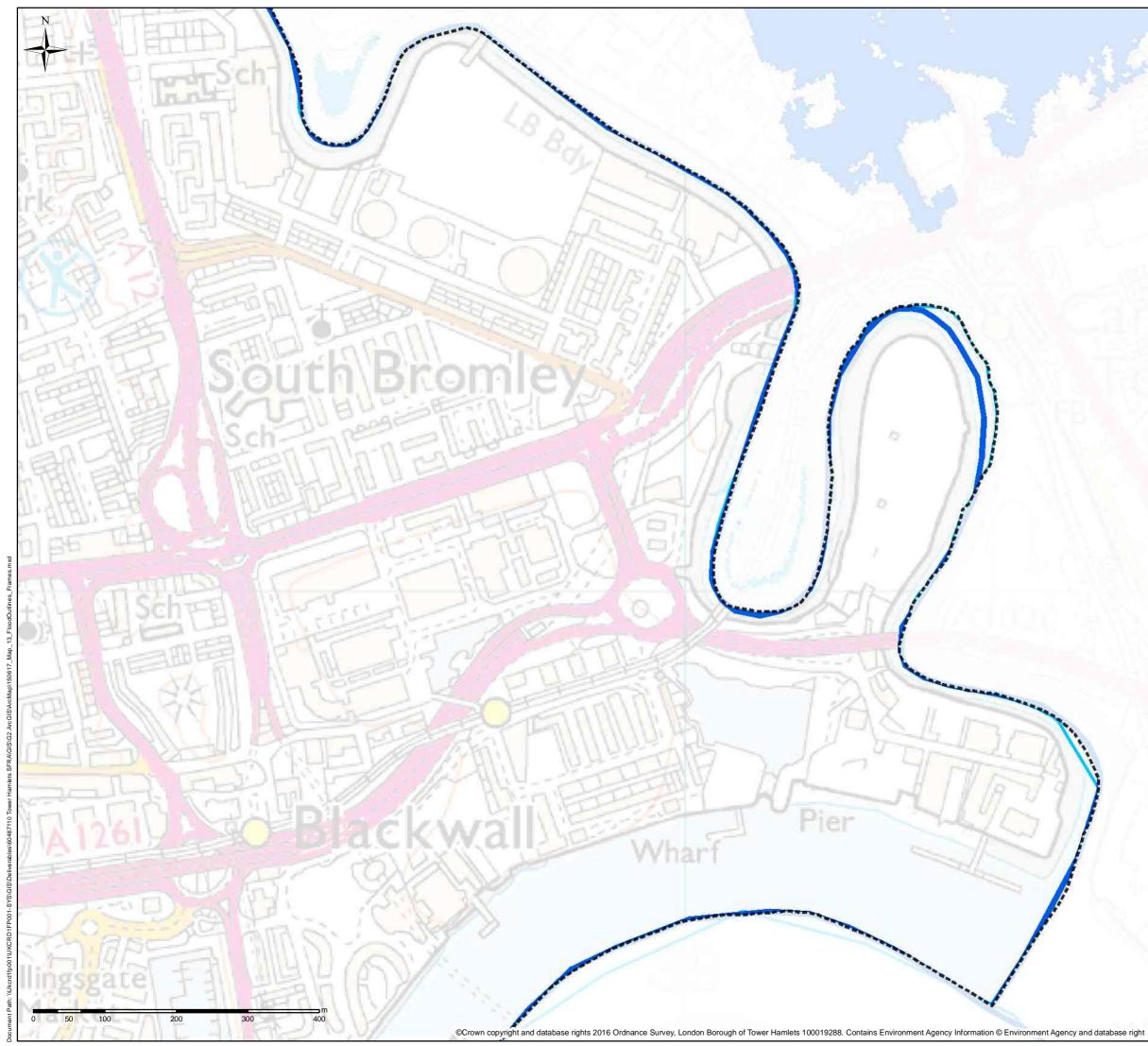


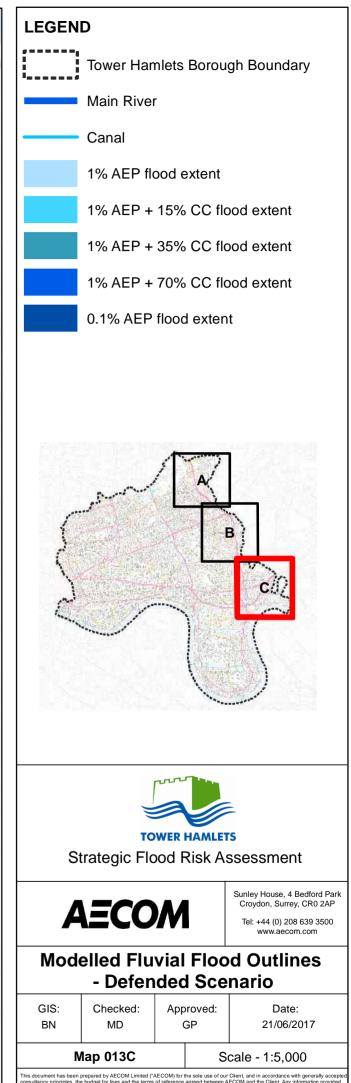


This document has been prepared by AECOM Limited ("AECOM) for the sole use of our Client, and in accordance with generally accept consultancy principles, the budget for less and the terms of reference agreed between AECOM and the Client. Any information provided by third parties and referred to herein has not been checked or verified by AECOM, unses otherwise acyressly stated in the document. No third party may rely upon this document without the prior and express written agreement of AECOM.









This document has been prepared by AECOM Limited ("AECOM) for the sole use of our Client, and in accordance with generally accept consultancy principles, the budget for fees and the terries of reference agreed between AECOM and the Client. Any information provided by third parties and referred to herein has not been checked or verified by AECOM, unless otherwise expressly stated in the document. No third party may rely upon this document without the prior and express written agreement of AECOM.

